Prime Commerical Location

Socorro, New Mexico

Listing Price: \$700,000

MLS 1058338

- 3 buildings, vacant lot
- 2.319 acresCalifornia St.frontage of 318.50 feet
- Located in the heart of Socorro on the city's busiest street and approx. 1 block from the Socorro Plaza.



Laura Tacker Assoc. Broker/Realtor License # 52801 Laurasellsnm@outlook.com Cell: (505) 480-4848 Office: (505) 865-5500



Kathleen Griego CRS, CIPS, NCEA License # 14901 kathleengriego@yahoo.com Cell: (505) 573-4347 Office: (505) 828-1000



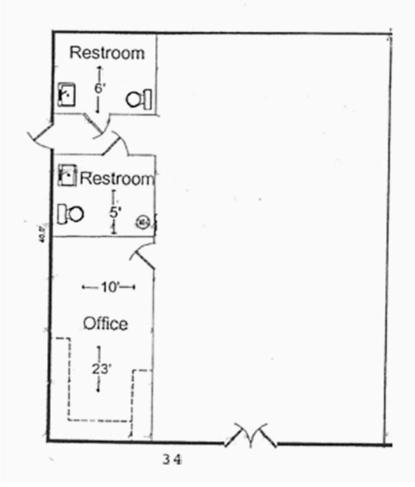


Property Summary: 202 A California



1,360 sq. ft, gas heater/refrigerated air, frame stucco, brick face

Vacant \$1,750 Rent + Utilities \$1,750 Deposit



202 A California Pictures



















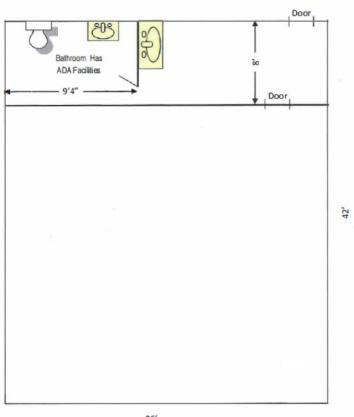


Property Summary: 202 B California



1,040 sq. ft, electric heat combo; frame stucco, brick face

\$1,200 Rent + Utilities \$1,200 Deposit



Property Summary: 216 California



1,700 sq. ft office space; two combination heat units; adobe stucco, brick face

Leased through 5/31/24 \$850 Rent + Utilities \$850 Deposit

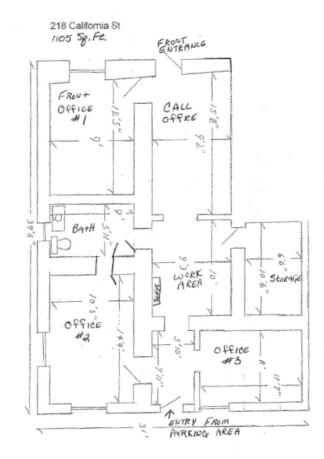


Property Summary: 218 California



1,105 sq. ft; 4/5 offices, handicapped bath and large storage area. Electric heat/evap cooling; adobe stucco, brick face

Leased through 4/15/24 \$600 Rent + Utilities \$600 Deposit



216 California Pictures















Property Summary: 300 California

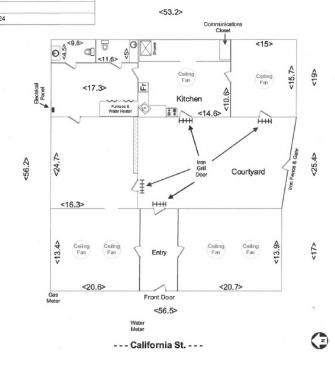


300 California, Socorro, NM 87801 Dimensions in decimal feet

2,424 sq. ft office space;2 gas heater/refrigerated air; adobe, stucco

Leased through 5/30/24 \$1,000 Rent + Utilities \$1,000 Deposit

Taxes: \$1,455



300 California Pictures







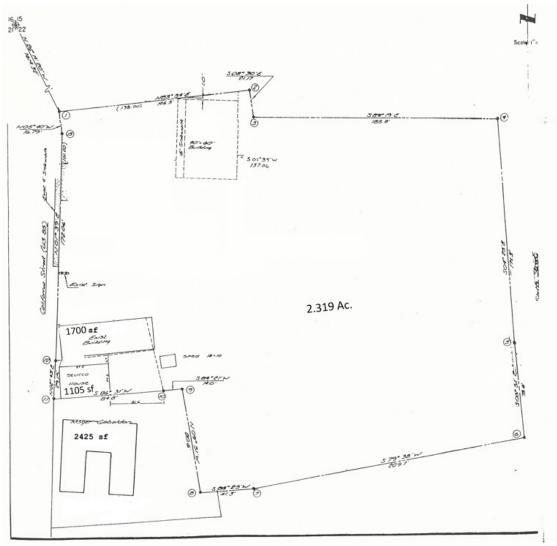








Property Summary: 300 A California Vacant Lot



2 access driveways to 6th Street and 3 access driveways to California Street.

Twin post lighted sign



Parking, Vacant Lot, Sign

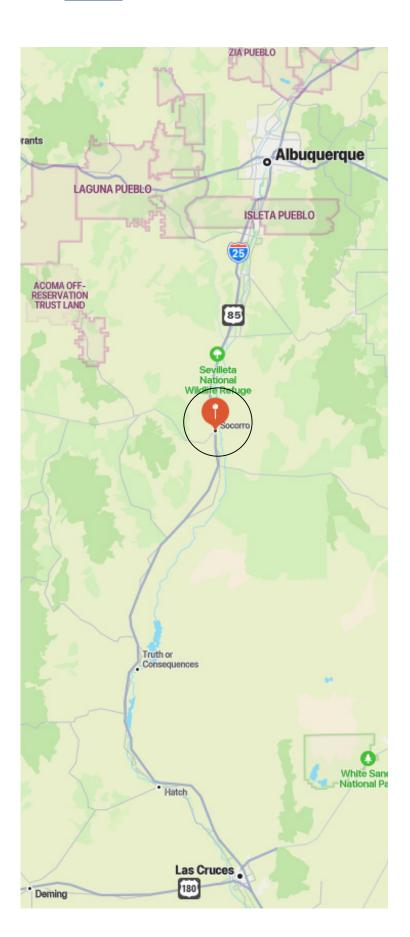






202A & B, 216-218, 300 California Street





Socorro, New Mexico

Population: 8,227

Socorro means "help" or "aid" in Spanish. In 1598 the explorers of the Juan de Oñate expedition first gave this name to the Pilabo Pueblo because the Pueblo people gave them needed food and shelter as they made their way north..

Rich in history, indigenous people traveled through Socorro along trails which eventually became the major highway: "Camino Real de Tierro Adentro", or "Royal Highway of the Interior Lands".

Location: Socorro is situated in Socorro County in the Rio Grande valley about 75 miles South of Albuquerque, the state's largest city.

Economy: Socorro's economy is fueled by technology based enterprises like New Mexico Institute of Mining and Technology aka NM Tech (ranked as one of the top regional universites in the U.S.), The Karl G. Jansky Very Large Array (VLA) Radio Telescopes, and White Sands Missile Range, which attract scientists and engineers from across the globe. Tourism, agriculture, and small business also support Socorro's economy.

Tourism: The many attractions of Socorro include: Bosque del Apache National Wildlife Refuge, Karl G. Jansky Very Large Array, New Mexico Tech Performing Arts Series, San Miguel Mission, Mineral Museum, Frank T. Etscorn Campus Observatory, New Mexico Tech Golf Course, Box Canyon, Escondida Lake, Sevilleta National Wildlife Refuge, Quebradas Backcountry Byway, San Lorenzo Canyon, Socorro's Historic District, Trinity Site, Fort Craig and much, much more!

Outdoor Recreation: The surrounding landscape offers ample opportunities for outdoor activities such as golf, hiking, biking, rock hounding, and rock climbing.

Community: Socorro has a close-knit community with a rich blend of cultures, including Hispanic, Native American, and Anglo influences. The town's residents take pride in their history and traditions while embracing modern influences.

Overall, Socorro offers a unique blend of history, culture, and natural beauty, making it an attractive destination for visitors and a pleasant place to live for its residents.